
Communities & Environment Policy & Scrutiny Committee River Safety 29.6.16

Dave Meigh



Context

- Following a series of deaths from drowning during winter 2013/14 RoSPA were commissioned to review water side safety arrangements.
 - a. River Ouse RSPCA / Water End to Millennium Bridge
 - b. River Foss Blue Bridge to "iron bridge" over Huntington Road / Arran Place
 - c. Rawcliffe Lake, Centurion Lagoon, Clifton Backies Pond, Chapmans Pond and Rowntree Park Lake

Timeline

- April 14 risk assessed and safety rated rivers, lakes and ponds
- June 14 initial findings presented to River Safety Advisory Group
- Sept 14 final report with detailed recommendations around two themes –
 - physical interventions and
 - education / awareness raising.
- Oct / Nov 14 Release of new funding and work programme starts


RoSPA recommendations & actions

- CYC to state its safety standards
- Consistency
- Implement action plan to meet standards for
 - Lifebuoy provision
 - Reduce the likelihood of people getting in the water
 - Assisting self rescue / to be rescued
 - Minor works to achieve above
 - Inspection and future maintenance

York safety standards

- Lifebuoys will be provided at regular intervals, be located near light columns, be accessible from the river e.g. adjacent to steps and take account of flood conditions.
- River bank edges will be defined by at least one of the following-
 - Natural vegetation or hedges
 - Fencing or bollards and chains
 - Changes in surface texture, curbs or paint.
- Where the riverbank has a smooth vertical wall or side, and no fencing is present, grab chains will be provided
- Where there is a build up of silt or debris this will be removed annually.

Actions 1, 2 & 4 Lifebuoys (old)



Actions 1,2 & 4 Lifebuoys (new)





Action 3 Inspection regime (old)



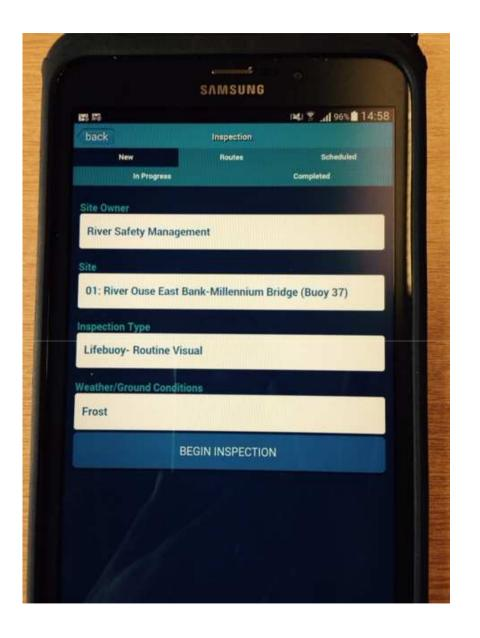
STREET SCENS

741	K	100	STATE OF E	MO						
AREXITA MEDICAL OF THE SMAND FORM MEAL.										
2000	2. r≥	29.	ress12/.9/.	20.14						
		<u>, </u>	of the second							
0	Sean More	LOGATION		Ubyfs .						
· · ·	PIVER		DAMAGE EDIED E		_HBARRES					
1	Cusa		12 K + BRAGUT		Ong over	X				
'	CA250	Straigh	etibural		Lorge"					
9	0.00	Near Bullance Year				/				
	14.14	Devel with Rosentree				,				
9	Ouse	Sakk čate				/				
	1988	Nuar Roomine park				_				
-	Guse	Riverside gates		i		~				
		Mear Royntise Cor 1	·			1/				
4.5	Cuse	park	ì			1				
	1	Near Rosentree parts				/				
	Guse	new toilets		i		"				
	[Near Terry societs				. /				
- 6	Ouse	ito'u				<u>ا ا</u>				
	T	Near 'oot of				1./				
7	Cuse	Clamenthorpe				1"				
		Bond Warehnose		i		1./				
- 6	Ouse	Skeldergalu	i			, "				
	Ì	Gricon's Stalth, Orpo				1./				
	<u> Dusc</u>	bridge steps				1				
	1,	Boot anding steps Wellington Row				1				
10	_[onse	West Esplanade								
11	Ouse	(Memerial Fence)				1				
	CALLED .	West Espianada				1/				
- 2	Cuse	(Carrastic shrub heit)								
	1	West is Swelmersigh Bridge,	ì .			1 /				
15	Ouso	Pana shortly Committee				10				
		T				1,-				
	Ouse	St Georges field				1				
	1	St Georges Feld,	i	2,4, 8 60 70		1~				
2€-	Case	Bille Stidge end		Rolling)		1~				
	1.	New Walk, Ulas		i		1				
27	Osiąe	Bridge and	·	i l		٠ .				
		New Walk, more old		\$ 10 0 00 de		$+$ \times				
78	Duse	Well house		Regarden)						
	J	New Yeal's coopsite		2,19 + 16 m		· in				
2'-	lOuse .	Sama Lerrace	\	reservable		1,2				
30 -	Cuse	New Walk, Opposite Ordenance Depot		RoP!		$+\chi$				
	9999	New Walk Capous		FUTTANCEL	F	! ,				
31	Cuse	Droenance Depoint		i	!	10				
	· faces	5 ce ra-de 5850.	POST C BARRET		140.00% 5-5	٠, ١				
32	70088	Foss basin is and	MUCHALLA	I	Be West S	$\exists \varkappa$				
		+	2	1	1 1000	-1				










Action 3
inspection
regime
(new software
PSS live)

Actions 5 to 7 edge protection (new)






Actions 5 to 7 edge protection (old and new)





Actions 5 - 7 Edge protection (new)



Actions 5 to 7 edge protection (increased)



Actions 5 to 7 edge protection (increased)





Action 8 Grab chain (& depth audit)





Action 8 Ladders








Action 9 (trip hazard)





Action 9 (sightlines)



Action 9 – (repairs)



Action 9 (refresh edge demarcation)



Action 9 (silt removal)







Action 9 new edge protection (following silt removal)



Action 9 (silt removal)





Action 9 (silt removal)



Action 9 (tidy up)





Action 9 (passive surveillance)



Action 11 Refresh slipway markings





Action 12 signage (old)



Action 12 signage (new)

CLIENT APPROVAL

ARTWORK PROOF

Client	City of York Council	Job No	NC5920	Signed	
		Designer		Print Name	
Date	13/08/2015	Page		Date	





10 (no) 210 x 300mm Aluminium Composite Material signs with riveted channels to rear 30 (no) 210 x 300mm Aluminium Composite Material signs with riveted channels to rear



Work in hand or planned

- Grab chains Few additional short stretches for the River Ouse
- Post and chains refresh at Wellington Row
- Lifebuoys five extra units to be installed
- Steps 2 sets River Ouse Clifton area
- Published updated Safety Standards

Suggestions not being implemented

- Handrails to steps and ramps navigation
- Protection from upper walk /cycleway e.g.
 Esplanade
- Grab chains where there are moorings or sports access is required e.g. Museum Gardens Esplanade
- Provision for significant flood events
- Emergency lighting under Ouse Bridge

Observations / comments / questions

